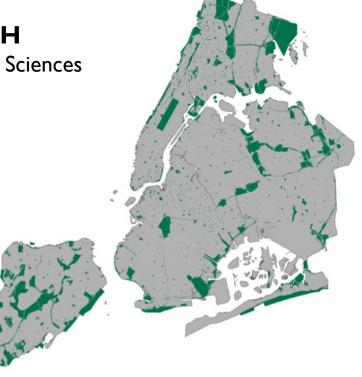
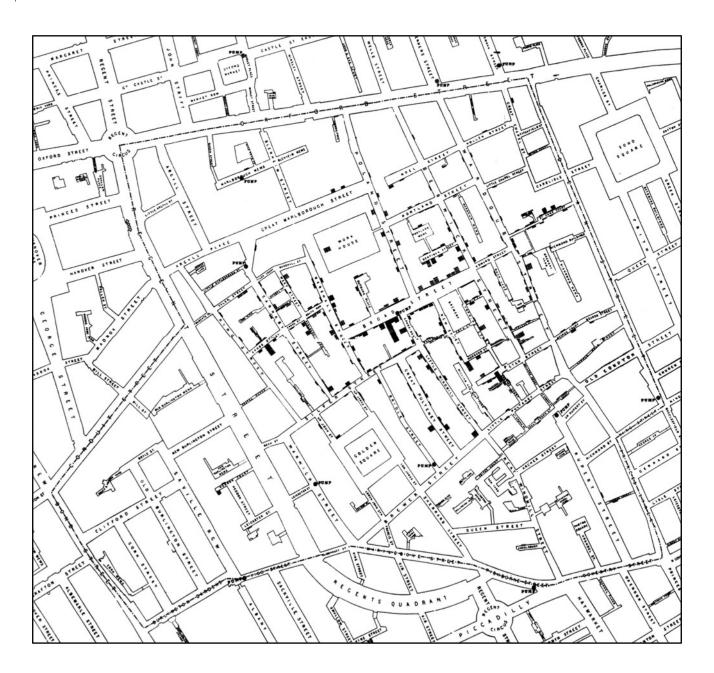
Community Mapping and Utilizing Geographic Data

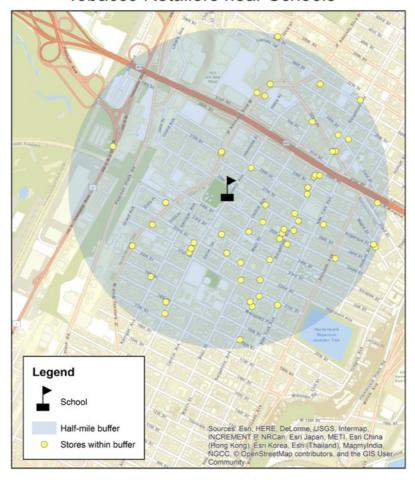
Daniel P. Giovenco, PhD, MPH

Assistant Professor of Sociomedical Sciences Mailman School of Public Health Columbia University



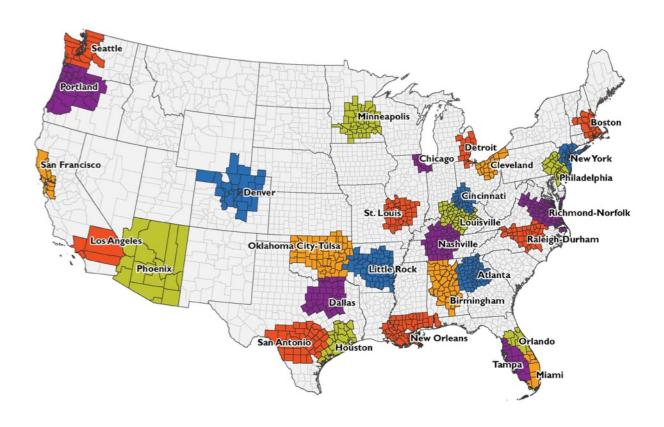



Tobacco Retailers near Schools





Tobacco sales data by Nielsen market region





Obamawhitehouse.archives.gov

"Precision medicine gives us one of the greatest opportunities for new medical breakthroughs that we have ever seen.

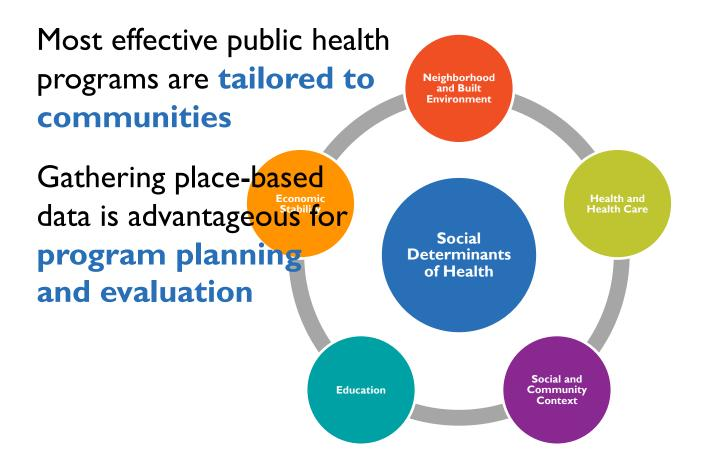
Doctors have always recognized that every patient is unique."



Medical treatments have historically been designed for the "average patient"



Communities are unique and strongly related to health behaviors and outcomes

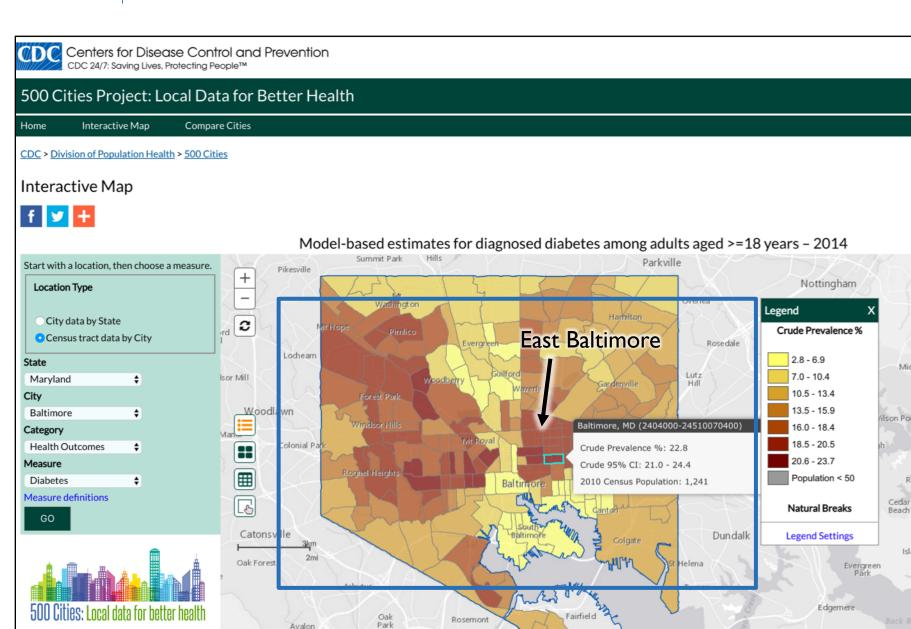


Enhancing interventions through local data collection

- Benefits of using geographic data
- Field data collection tools and resources
- Accessing existing geographic data
- Limitations/challenges using local data

Benefits of using geographic data

- Assists in decision-making when used as a needs assessment tool
 - Resource allocation
 - Targeted intervention strategies



Benefits of using geographic data

- Assists in decision-making when used as a needs assessment tool
 - Resource allocation
 - Targeted intervention strategies
- Maps are persuasive and easily understood by stakeholders and community members



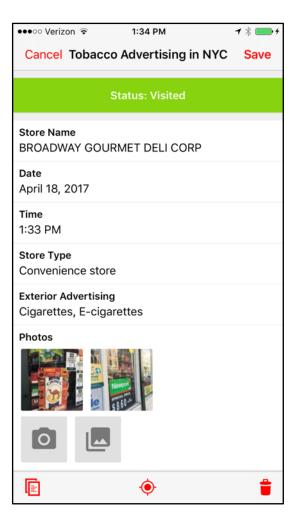
Benefits of using geographic data

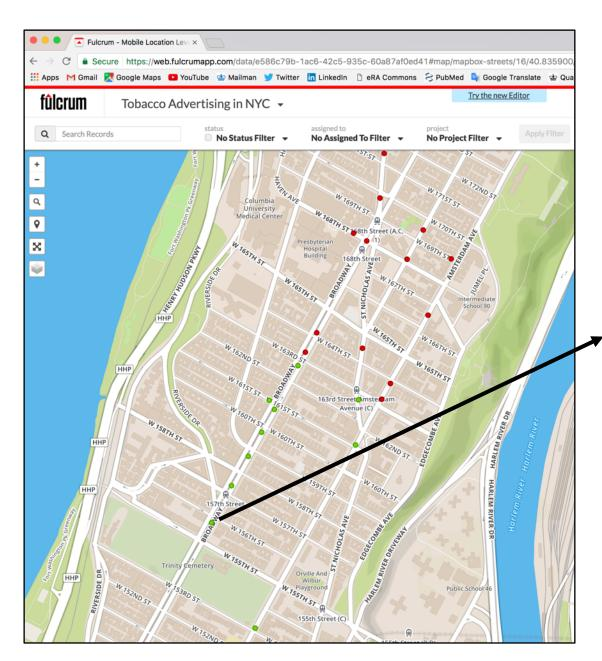
- Assists in decision-making when used as a needs assessment tool
 - Resource allocation
 - Targeted intervention strategies
- Maps are persuasive and easily understood by stakeholders and community members
- Applications and software for data collection and map-making now more affordable and easy-to-use

Field data collection tools and resources

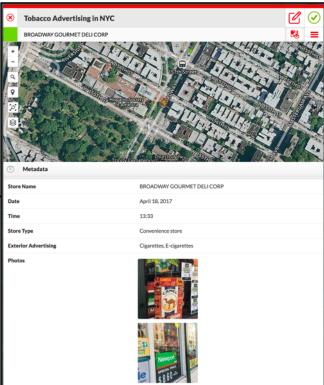


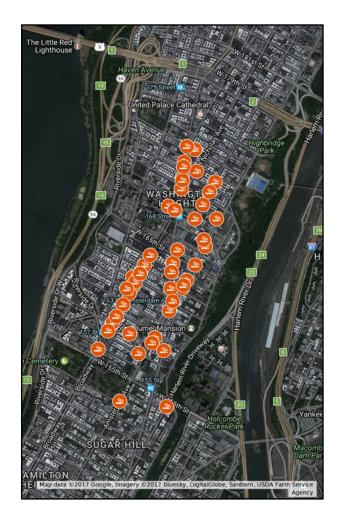


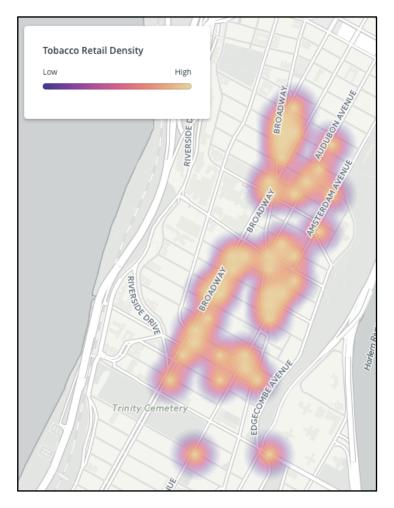










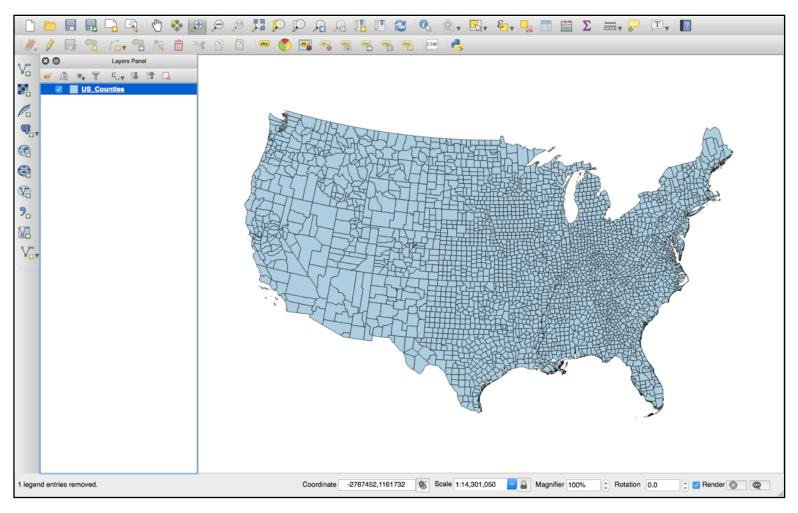







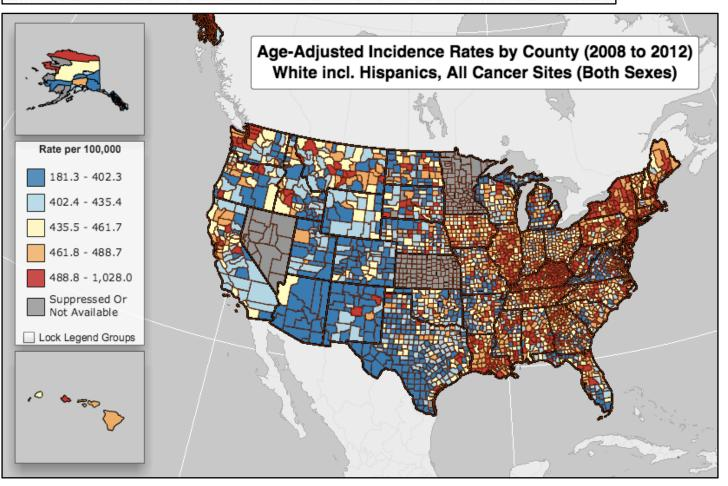


QGIS

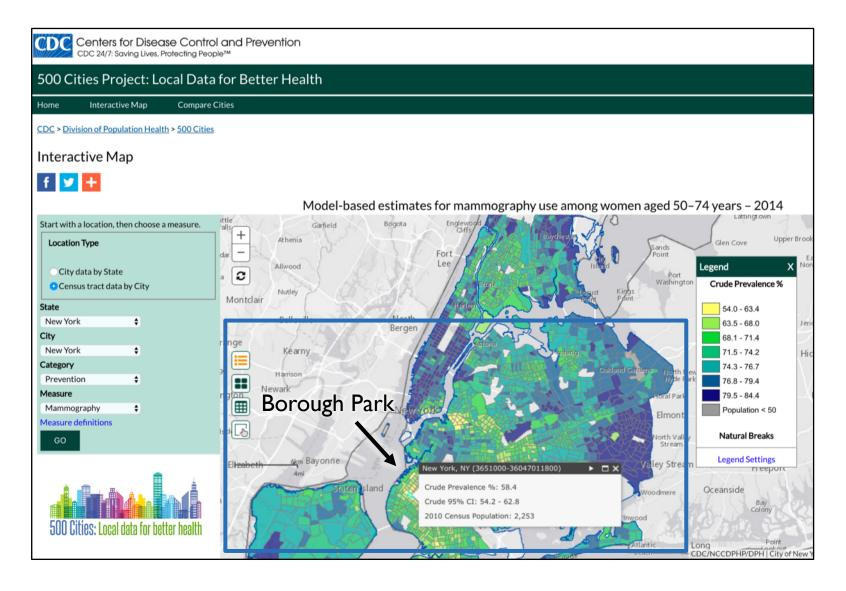


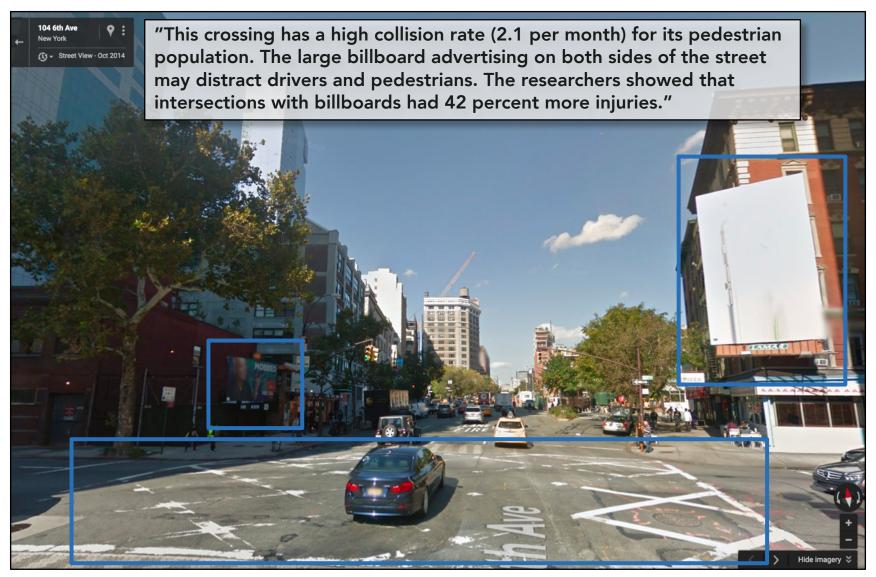
Accessing existing geographic data





Accessing existing geographic data





Mooney SJ, DiMaggio CJ, Lovasi GS, et al. Am J Public Health. 2016

Limitations/challenges using local data

- Field data collection can be cumbersome
- Environments dynamic and constantly changing
- Mapping/analysis requires basic knowledge of geographic information systems
- Access to existing geographic datasets limited
 - Privacy concerns
 - Smaller areas produce unstable estimates

Summary

- "Place" impacts health behaviors and outcomes
- Documenting community features and local health data can enhance the effectiveness of interventions
 - Assessing needs
 - Program planning & evaluation
- Geographic data is increasingly accessible and should be incorporated in all sectors of public health
 - Research
 - Practice
 - Policy-making

Thank you!